FEATURE TERMS for AUSTRALIAN TOPONYMY

ANPS TECHNICAL PAPER No. 3

2015



FEATURE TERMS for AUSTRALIAN TOPONYMY

FEATURE TERMS for AUSTRALIAN TOPONYMY

David Blair and Jan Tent

ANPS TECHNICAL PAPER No. 3

August 2015



ANPS Technical Papers ISSN 2203-2800

Also in this series:

ANPS Technical Paper 1

'A standard geographic feature catalogue for toponymic research' (2008)

ANPS Technical Paper 2

'Motivations for naming: a toponymic typology' (2009)

Published by Placenames Australia (Inc.) PO Box 5160 South Turramurra NSW 2074

CONTENTS

1	Introduction	1
2	Feature Terms and Generics	1
3	Feature Sets	2
4	The Taxonomic Structure	3
Ref	erences	5
App	pendix 1: Feature Terms and their Definitions	6
App	pendix 2: Feature Sets and their Definitions	24
Apı	pendix 3: The Taxonomy of Feature Sets and Terms	28

1 Introduction

In a previous paper¹ we established a standardised set of designations for Australian geographic features. The feature catalogue outlined there, consisting of 114 feature sets and 525 feature terms, displayed the same level of generality and the same feature coverage as the set of existing codes used by the Gazetteer of Australia². The items in the catalogue were, to a large extent, coextensive with those required by the various naming authorities within Australia, as represented by the Committee for Geographical Names of Australasia (CGNA).

The scope of the Australian National Placenames Survey, however, is narrower than that of those naming authorities. The task of the Survey is to investigate the history, meaning and origin of each toponym used for a geographic feature or inhabited locality in Australia. For reasons to do with establishing the history of habitation names, the Survey also includes a small number of other features within its scope: historical features such as cemeteries, railway stations, rural properties and homesteads, and survey points such as trig stations. The number of features formally included within the scope of the Survey is 225 (with 75 synonymous cross-referenced terms), mapped onto 76 sets.

In the previous paper, a taxonomy of features was generated by an intuitive set of binary semantic components. The process was top-down: the *semantic components* produced a taxonomic structure in which various nodes represented *feature sets*, which were in turn manifested by a number of *feature terms*.

In this present paper we begin by discussing the nature of the ANPS feature terms and how they are identified; secondly, we compare the reduced system of feature sets to the original wider structure; and finally, the overall taxonomy is re-presented in its reduced form.

2 Feature Terms and Generics

The intent of our catalogue is to list and define all the feature terms that are within the scope of ANPS research (and then to map those terms to the more general categories called feature sets, which are identified by feature codes).

It should be noted that, even within the ANPS area of interest (that is, geofeatures and civic features), some elements are rarely subject to naming. Within the category of historical features, for instance, *aircraft wreck sites*, *ruins* and *cairns* are usually unnamed. Since these features are not toponymically relevant, they can be omitted from the catalogue.

Toponymic theory states that placenames in their archetypal form consist of two elements: a specific, and a generic. The specific element is akin to a person's first or given name, whilst the generic element is akin to a person's family name. Toponyms can consist of a specific alone (e.g. Darwin, Sydney, Perth) or a specific occurring either before or after an accompanying generic (e.g. Botany Bay, or Mount Kosciuszko). Placenames may also comprise the definite article with an accompanying specific or generic or both (e.g. The Three Sisters, The Armchair, The Basin, The Bight, The Battery Creek, The Bunyip Waterhole).

The generic element is often a geographic feature term, designating what type of geofeature or civic feature it is. Eligible terms for the ANPS catalogue will commonly appear as generic

¹ 'A standard geographic feature catalogue for toponymic research', *ANPS Technical Paper No. 1*, 2008-2014

² Gazetteer of Australia. Canberra: Geoscience Australia, 2012.

elements within toponyms, as do *bay*, and *mount* in the examples given. Such generic terms are prime candidates for inclusion in the catalogue.

Some generic terms, however, are extremely specialised in some way; they may be regionally restricted, or they may just be very uncommon. (The term *cogie*, for example, is used only in south-western NSW and occurs only once as generic. *Fells*, although more widely known, is recorded only once in the *Gazetteer of Australia* as a generic element.) Such generics, if they are included at all, are not given a main entry in the catalogue but are listed as a cross-reference to a main feature term. In effect, each is treated as a synonym of a feature term. The only exceptions to this practice are those generics which are so distinct in meaning that they cannot be regarded as genuinely synonymous with a listed feature term.

Not all terms which are useful for classification purposes can be found as the generic element in a toponym. (The terms *bill* and *meander* may be useful labels for various features, but they are not currently used as a generic element in Australian placenames.) In such cases, it is important to establish whether the term is used in Australia; an entry in the standard dictionaries of Australian English or in the CGNA *Glossary* will be sufficient justification for inclusion in the catalogue.

The process, then, of establishing this feature term catalogue is one of identifying terms which are used in Australia, either as the generic element in a toponym or as a recognised descriptor for features, and defining each term in an entry which also includes any synonymous terms. A typical entry from the feature term catalogue shows the feature term, the definition, and synonyms.

bend A curve in the course of a stream. *Also:* elbow, river bend. *Theme:* INLAND WATER *Feature set:* <BEND>

The two additional elements in the entry, *Theme* and *Feature set*, are discussed in the following sections of this paper. The full catalogue of feature terms is to be found in Appendix 1.

3 Feature Sets

For the purposes of research analysis, a level of generalisation above that of feature terms and their synonyms is useful. For this reason, the 225 feature terms in the ANPS catalogue are tagged with codes which represent 76 feature sets. (This total is reduced from the 114 of the previous paper, to reflect the narrower focus of the ANPS Database.) The feature sets operate at a higher level of abstraction than the terms themselves, and each is labelled with an alpha code of 2-5 characters. Most can be manifested by more than one feature term.

A typical entry from the list of feature sets shows the feature code, its definition, its included feature terms (and any synonyms of those terms, in parentheses).

BEND A section of a stream which incorporates a significant change in the stream's general direction *Included terms:* bend (elbow, river bend), meander

The additional element, *Theme*, is discussed in the next section.

The definitions of the feature sets and feature terms in the catalogue are intended to apply to the Australian environment and culture, and are informed by the relevant entries in several published reference works. Those sources are listed in the *References* listed at the end of this discussion. The full catalogue of feature sets is to be found in Appendix 2.

4 The Taxonomic Structure

The structural taxonomy on which this analysis is based does not differ in principle from that which was presented in the earlier paper; it is presented (in its current reduced structure) in the charts of Appendix 3. The semantic components on which it is based are a subset of the original 73, and are not therefore reproduced here. The essential structure of the taxonomy, based on the application of those semantic components, is represented in Figure 1.

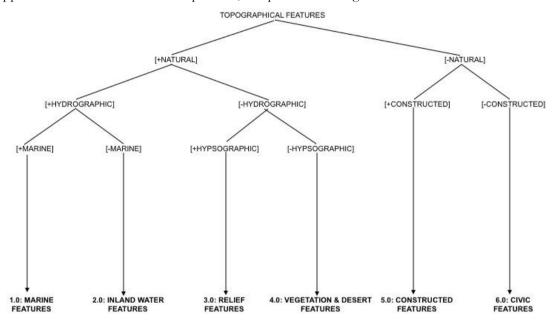


Figure 1: The six Themes of topographical features

A tabular summary appears below (Table 1). It will be seen that categories (or *Themes*) 1.0 to 4.0 all relate to natural geographic features; categories 5.0 Constructed Features and 6.0 Civic Features, however, are non-natural and contain those sets most likely to be outside the scope of the Survey. For this reduced ANPS feature catalogue, all items from the Constructed Theme have been removed, with the exception of the following seven feature sets and their included feature terms:

```
<HMSD> aboriginal outstation (outcamp, outstation), homestead, station² (run²)
<RSTA> railway station (station¹)
<TRIG> trig station
<CEM> cemetery, graveyard
<MONU> cairn, column, marker, monument, obelisk, shrine
<SITE> historic area (historic locality), historical reconstruction, historic site (heritage place), tree
<BLDG> post office
```

The *Civic* Theme, while non-natural, is nevertheless of central interest to the Survey since it relates to habitation features. The names of dwelling places and their administrative structures belong to this Theme, and so all sets and features within category 6.0 have been retained. As noted above, however, some features which belong within the schema are not normally given names (a ruin, or aircraft wreckage, for example) and are therefore omitted as being toponymically irrelevant.

In Table 1, categories which have been totally excised from this highly-focused taxonomy are shown in italics.

TABLE 1 Taxonomy of Toponymic Features

1.0	Marin	e featur	es				
	1.1	Undersea features					
	1.2	Surface features					
				1.2.1	Landform features		
				1.2.2	Sea features		
2.0	Inland	d water f	features				
	2.1	Under	water fe	atures			
	2.2	Surfac	Surface features				
		2.2.1	Landfo	orm fea	tures		
		2.2.2	River a	ınd lake	e features		
			2.2.2.1	Riveri	ne features		
			2.2.2.2	Lacust	trine features		
3.0	Relief	features	3				
	3.1	Relief	features	: elevate	ed		
	3.2	Relief	features	: non-el	levated		
4.0	Veget	Vegetation and desert features					
	4.1	Veget	ation fea	tures			
	4.2	Deser	t feature	s			
5.0	Const	ructed f	eatures				
	5.1	Trans	port feat	ures			
	5.2	Comm	unications	features			
	5.3	Hydro	<i>y y</i>				
	5.4	Historical features					
	5.5	Mining	g features				
	5.6	Milita	<mark>ry</mark> features				
	5.7	Trig fo	eatures				
	5.8	Dwelling features					
	5.9	Agricultural features					
	5.10	Educa	t <mark>ion</mark> featur	res			
	5.11	Recreation features					
	5.12	Buildi	<mark>ng</mark> feature	es.			
6.0	Civic	features					
	6.1	Gove	rnment				
	6.2	Non-g	governm	ent			

The six Themes established by the taxonomy, with their included feature sets, are presented below.

Marin	<i>ie</i>						
	ANCH	BATH	BAY	ВСН	BGHT	CAPE	
	CHAN	COVE	ENTR	GULF	HBR	IS	
	ISTH	LAGN	PT	SEA	SHOL	SND	
	STR						
Inland	l Water						
	BEND	ESTY	LAKE	LBATH	LBAY	LBCH	
	LCAP	LCOV	LIS	LPT	RCH	SPRG	
	STRM	WRFL	WTRH				
Relief	•						
	CAVE	CLIF	DEPR	DUNE	GORG	HILL	
	LDGE	МТ	PASS	PEAK	PL	RDGE	
	RNGE	ROCK	SLP	SPUR	TOR	VAL	
	VCRT						
Veget	ation & Desert						
	DSRT	FLD	FRST	PAN	PLAN	PLN	
	SWMP	WOOD					
Constructed							
	BLDG	CEM	HMSD	MONU	RSTA	SITE	
	TRIG						
Civic	Civic						
	CNTY	DI	LOCB	LOCU	PRSH	STAT	
	SUB	URBN					

References

Butler, Susan (ed.) *Macquarie Dictionary*. 6th edition. Sydney: Macquarie Dictionary Publishers Pty. Ltd.

Committee for Geographical Place Names in Australia. *Glossary of Generic Terms*, Version 1,0. Intergovernmental Committee on Surveying and Mapping, 1996.

ICSM Special Interest Group on Object Oriented Topographic Data. *Standardised National Feature Codes: Outcomes from Workshop*, 19-20 April 2004 Version 1.0. Intergovernmental Committee on Surveying and Mapping, 2004.

http://www.icsm.gov.au/topo/standardised national feature codes.pdf

International Hydrographic Organization. *Hydrographic Dictionary*, Part 1, Volume 1, English. Special Publication No. 32, 5th edition. Monaco, 1994.

<http://www.iho.int/iho_pubs/standard/S-32/S-32-eng.pdf>

Moore, Bruce (ed.) *The Australian Oxford Dictionary*. Melbourne: Oxford University Press, 1999. Oxford English Dictionary Online (2015). Oxford University Press. http://www.oed.com Pearsall, Judy (ed.) *The New Oxford Dictionary of English*. Oxford: Oxford University Press, 1998 Pidwirny, Michael and Scott Jones. *Glossary of Terms*. PhysicalGeography.net, 2010.

<http://www.physicalgeography.net/glossary.html>

Ramson, W.S. (ed.) The Australian National Dictionary: a dictionary of Australianisms on historical principles. Canberra: Oxford University Press, 1988.

Rooney, Kathy (ed.) Encarta World English Dictionary. Sydney: Pan Macmillan Australia, 1999

Appendix 1: Feature Terms and their Definitions

Glossary of Included Feature Terms

- **aboriginal outstation** An area of land on which a small community of Aboriginal people lives away from larger settlements. *Also:* **outcamp, outstation**. *Theme:* CIVIC *Feature set:* <HMSD>
- **amphitheatre** A basin-shaped hollow, particularly one having steep sides. Theme: RELIEF Feature set: <DEPR>
- **anabranch** A stream that separates from a river and follows its own course before re-entering the river downstream. *Theme:* INLAND WATER *Feature set:* <STRM>
- anchorage An area for ships to anchor, sufficiently sheltered by reefs, sandbanks or islands to give protection from seas. Also: roads, roadstead. Theme: MARINE Feature set: <ANCH>
- **arboretum** A botanical garden planted with many types of trees or shrubs. Theme: VEGETATION & DESERT Feature set: <PLAN>
- **archipelago** A group or chain of islands in the sea. *Also:* **island group**. *Theme:* MARINE *Feature set:* <IS>
- **arm**¹ A long, narrow and natural body of water extending from a sea or harbour into the neighbouring landscape. *Theme:* MARINE *Feature set:* <COVE>
- **arm**² A long, narrow and natural body of water extending from a lake into the neighbouring landscape. *Theme:* INLAND WATER *Feature set:* <LCOV>
- backwash → backwater. Theme: INLAND WATER Feature set: <STRM>
- **backwater** Still or stagnant water beside a stream which is fed by its own back flow. *Also:* **backwash**. *Theme:* INLAND WATER *Feature set:* <STRM>
- **bank**¹ An elevation of the sea floor, over which the depth of water is relatively shallow, but sufficient for safe surface navigation. *Theme:* MARINE *Feature set:* <BATH>
- **bank**² A shallow area of shifting sand or mud in the bed of a river or lake. *Theme:* INLAND WATER *Feature set:* <LBATH>
- **bar**¹ A ridge or succession of ridges of sand or other material across the mouth of a river or harbour or just offshore, which may obstruct navigation. *Theme:* MARINE *Feature set:* <BATH>
- bar² A ridge or succession of ridges of sand or other material across the course of a stream, which may obstruct navigation. Theme: INLAND WATER Feature set: <LBATH>

- **basin** A depression or hollow in the earth's surface, wholly or partly surrounded by higher land, particularly one which is drained by a river and its tributaries. *Theme:* RELIEF *Feature set:* < DEPR>
- bay¹ A well-marked indentation made by the sea into a coastline, larger than a cove, whose penetration is in such proportion to the width of its mouth as to partly surround its waters, and which thus constitutes more than a mere curvature of the coast. *Theme:* MARINE *Feature set*: <BAY>
- bay² A well-marked indentation made by a lake into its shoreline, larger than a cove, whose penetration is in such proportion to the width of its mouth as to partly surround its waters, and which thus constitutes more than a mere curvature of the shore. Theme: INLAND WATER Feature set: <LBAY>
- **beach**¹ A sloping seashore that is periodically washed by waves or tides and is usually covered with sand or gravel. *Theme:* MARINE *Feature set:* <BCH>
- **beach**² A sloping shore of a lake or a low stretch of river's edge, usually covered with sand or gravel. *Theme:* INLAND WATER *Feature set*: <LBCH>
- **bend** A curve in the course of a stream. *Also:* **elbow, river bend**. *Theme:* INLAND WATER *Feature set:* <BEND>
- **bight** A crescent-shaped indentation in the coastline, of large extent and not more than a 90 degree sector of a circle. *Theme:* MARINE *Feature set.* <BGHT>
- **bill** A small narrow beak-like projection of land into the sea. *Theme:* MARINE *Feature set:* <PT>
- **billabong** A waterhole in a stream or in an anabranch, which is replenished only in times of flood. *Theme:* INLAND WATER *Feature set:* <WTRH>
- **blowhole** A vent in a sea cliff connecting with a cave below through which spray is forced. *Theme:* RELIEF *Feature set.* <CAVE>
- **bluff** A high steep bank or cliff, especially one with a broad face, either inland or on the coast. *Theme:* RELIEF *Feature set:* <CLIF>
- **bombora** A submerged reef or rock which produces a wave or dangerous current above it. *Theme:* MARINE *Feature set:* <BATH>
- **bottom** Low-lying alluvial land adjacent to a river. *Theme:* VEGETATION & DESERT *Feature set:* < PLN>
- **boulder** A large detached rock, rounded or worn. *Theme:* RELIEF *Feature set:* <TOR>
- **boundary** A border or defined line which delineates or divides an area or areas. *Theme:* CIVIC *Feature set:* <LOCU>
- **breakaway** A steep cliff connecting the old and new plateaus formed by the collapse of a tabletop, mesa or the like. *Theme:* RELIEF *Feature set:* <CLIF>
- **brook** → **creek**. Theme: INLAND WATER Feature set: <STRM>

- **brush** A tract of country, not large in extent, which is uncultivated and which bears a dense growth of low-growing bushes or shrubs. *Also:* **scrub**. *Theme:* VEGETATION & DESERT *Feature set:* <WOOD>
- burn → creek. Theme: INLAND WATER Feature set: <STRM>
- **bush** A tract of country, not large in extent, which is uncultivated and covered with bushes or trees. *Theme:* VEGETATION & DESERT *Feature set:* <WOOD>.
- A small residual of a mesa, the level top being the upper surface of the hard stratum and little lowered by erosion; the slopes on all sides are escarpments and its maximum horizontal dimension in any one direction is about 400 metres. Theme: RELIEF Feature set: <TOR>
- **buttress** A very steep spur projecting from a hill, mountain, plateau, range etc., having the appearance of supporting it. *Theme:* RELIEF *Feature set:* <SPUR>
- **cairn** A heaped pile of stones set up as a monument or tombstone. *Theme:* CONSTRUCTED *Feature set:* <MONU>
- **canyon** A deep valley, relatively narrow but of considerable size, bounded by steep slopes, and formed by a river. *Also:* **gorge, ravine**. *Theme:* RELIEF *Feature set:* <GORG>
- **cape** An elevated protrusion of land into the sea. *Also:* **ness, promontory**¹. *Theme:* MARINE *Feature set:* <CAPE>
- **cascade** A waterfall over a set of steep rocks, or a series of small waterfalls. *Also:* **falls**. *Theme:* INLAND WATER *Feature set:* <WRFL>
- **cataract** A waterfall of considerable size, in both flow and height. *Theme:* INLAND WATER *Feature set:* <WRFL>
- **catchment** A large depression from which rainwater is drained into a river or stream, which then carries the water into the sea or a lake; its boundary is defined by the ridge (or watershed) beyond which water flows in the opposite direction. *Theme:* RELIEF *Feature set:* <DEPR>
- **cave** A hollowed-out natural cavity in the earth with an opening to the surface. *Also:* **cavern.** *Theme:* RELIEF *Feature set:* <CAVE>
- cavern → cave. Theme: RELIEF Feature set: <CAVE>
- **cay** A small sand or coral-fragment island with scant vegetation, formed by transient wind and sea action. *Theme:* MARINE *Feature set:* <IS>
- **cemetery** A burial ground, not attached to a church or chapel, and larger than a graveyard. *Theme*: CONSTRUCTED *Feature set*: <CEM>
- **channel** A comparatively deep and narrow marine route for vessels through shallower waters. *Theme:* MARINE *Feature set:* <CHAN>

- **chasm** A particularly narrow portion of a gorge or ravine where the width is significantly exceeded by the depth and the sides are vertical or nearly so. *Theme:* RELIEF *Feature set:* <GORG>
- **cirque** A deep rounded hollow or amphitheatre on a mountain side formed by glacial action. *Theme:* RELIEF *Feature set:* <GORG>
- A centre of population, commerce, and culture with all essential services; a town of significant size and importance, generally accorded the legal right to call itself a city under either the Local Government Act, the Crown Lands Act or other instruments put in place by Government. Theme: CIVIC Feature set: <URBN>
- **claypan** A depression in the ground of hardened impervious clay which retains water. *Theme:* VEGETATION & DESERT *Feature set:* <PAN>
- **clearing** An area of ground within a forest area which has been, or appears to have been, cleared of trees and scrub. *Theme:* VEGETATION & DESERT *Feature* set: <PLN>
- cliff A perpendicular or steep face of rock considerable in height, either inland or along the coast. Also: wall. Theme: RELIEF Feature set: <CLIF>
- cogie → swamp. Theme: VEGETATION & DESERT Feature set: <SWMP>
- col → saddle. Theme: RELIEF Feature set: <PASS>
- **column**¹ An large detached rock, taller than it is wide and roughly cylindrical in shape. *Theme:* RELIEF *Feature set:* <TOR>
- **column²** A large rock which is part of an elevated relief feature but which is prominent for its tall and cylindrical aspect. *Also:* **pillar**, **rock column**. *Theme:* RELIEF *Feature set:* <ROCK>
- **column³** An upright structure shaped like a long cylinder, constructed as a memorial. *Theme:* CONSTRUCTED *Feature set:* <monup
- cone → sugarloaf. Theme: RELIEF Feature set: <HILL>
- copse → grove. Theme: VEGETATION & DESERT Feature set: <WOOD>
- **corner**¹ An unbounded locality centred on a place where two roads meet. *Also:* **road corner.** *Theme:* CIVIC *Feature set:* <LOCU>
- corner² An unbounded locality centred on a point where a State or Territory border diverges or where two or more border lines meet. *Theme:* CIVIC Feature set: <LOCU>
- **county** A large territorial division of a State into land units for administrative purposes. *Theme:* CIVIC *Feature set:* <CNTY>
- cove¹ An indention made by the sea in the coastline, smaller than a bay, but with sufficient curvature to provide shelter. Theme: MARINE Feature set: <COVE>

- cove² An indention made by the waters of a lake in its shoreline, smaller than a bay, but with sufficient curvature to provide shelter. *Theme:* INLAND WATER *Feature set:* <LCOV>
- **cowal** A small swampy hollow in red-soil country. *Theme:* VEGETATION & DESERT *Feature set:* <SWMP>
- **crag** A prominent rocky outcrop on an elevated relief feature. *Also:* **rock**⁴. *Theme:* RELIEF *Feature set:* <ROCK>
- **crater**¹ A cup-shaped depression in a hill or mountain, produced by volcanic eruption. *Theme:* RELIEF *Feature set:* <VCRT>
- **crater**² A bowl-shaped depression formed by the impact of a meteorite. *Theme:* RELIEF *Feature set:* <DEPR>
- **creek** A natural watercourse, greater than a gully but of lesser size and length relative to a river and ultimately flowing into another creek or a river. *Also:* **brook, burn, rivulet, run.** *Theme:* INLAND WATER *Feature set:* <STRM>
- **dell** A small valley or hollow, usually wooded. *Theme:* RELIEF *Feature set:* <VAL>
- **depression** A hollow or relatively sunken area of land. *Theme:* RELIEF *Feature set:* < DEPR>
- **desert** An almost barren large tract of land in which the precipitation is so scanty or spasmodic that it will not adequately support vegetation. *Theme:* VEGETATION & DESERT *Feature set:* < DSRT>
- **district**¹ \rightarrow **local government area**. Theme: CIVIC Feature set: <DI>
- **district**² A tract of country, up to about 1600 km² in area, distinguished by certain common characteristics, natural or cultural. *Theme:* CIVIC *Feature set:* <LOCB>
- **divide** A line of hills or mountains which acts as a watershed. *Theme:* RELIEF *Feature set:* <RNGE>
- **downs** Open rolling grassland, usually in the high country with fairly smooth slopes. *Theme:* VEGETATION & DESERT *Feature set:* <PLN>
- **dune[s]** A mound, ridge or hill of drifted sand, formed by the action of the wind. *Also:* **sandhill[s]**. *Theme:* RELIEF *Feature set:* <DUNE>
- elbow → bend. Theme: INLAND WATER Feature set: <BEND>
- **entrance** An opening or passage from the sea into a harbour or lake. *Theme:*MARINE *Feature set:* <ENTR>
- **escarpment** A continuous line of cliffs or steep slopes, formed by faulting or erosion. *Theme:* RELIEF *Feature set:* <CLIF>

- **estuary** The mouth of a river where tidal effects are evident and where mixing of salt and fresh water occurs. *Theme:* MARINE *Feature set:* <ESTY>
- falls \rightarrow cascade. Theme: INLAND WATER Feature set: <WRFL>
- fault A fracture in the earth's crust along which movement has taken place and where the rock strata on the two sides do not match. *Theme:* RELIEF Feature set: <RDGE>
- field A piece of open or cleared agricultural land suitable for grazing or for growing hay. Also: meadow, pasture. Theme: VEGETATION & DESERT Feature set: <FLD>
- **fishing spot** A location off-shore or in a stream or lake, suitable for fishing because of its permanent underwater characteristics, and recognised as such by anglers. *Theme:* CIVIC *Feature set:* <LOCU>
- flat A relatively level piece of ground, smaller in extent than a plain, within an area of greater relief. *Theme:* VEGETATION & DESERT *Feature set:* <PLN>
- **forest** Uncultivated tree-covered land of considerable extent, usually more extensive than a wood. *Theme:* VEGETATION & DESERT *Feature set:* <FRST>
- **gap** A deep sloping ravine or cleft cutting a mountain ridge. *Theme:* RELIEF *Feature set:* <PASS>
- **garden** An area of land used for the cultivation of ornamental plants, herbs, fruit, vegetables etc. *Theme:* VEGETATION & DESERT *Feature set:* <FLD>
- **gnamma hole** A natural hole in a rock in which rainwater collects. *Theme:* INLAND WATER *Feature set:* <WTRH>
- **gorge** → **canyon**. *Theme:* RELIEF *Feature set:* <GORG>
- gradient \rightarrow slope. Theme: RELIEF Feature set: <SLP>
- **grassland** An area in which the natural vegetation consists primarily of perennial grasses. *Also:* **prairie**. *Feature set:* <PLN>
- **graveyard** A burial ground, smaller than a cemetery, and especially one in a churchyard. *Theme:* CONSTRUCTED *Feature set:* <CEM>
- **grotto** A small picturesque cave. Theme: RELIEF Feature set: <CAVE>
- **grove** A small wood or group of trees. *Also:* **copse**. *Theme:* VEGETATION & DESERT *Feature set:* <WOOD>
- **gulf** An area of sea partly enclosed by land, taking the form of a long narrow stretch of water larger than a loop. *Theme:* MARINE *Feature set:* <GULF>
- **gully**A natural watercourse, of lesser size and length relative to a creek, and which carries water only after rain. *Theme:* INLAND WATER *Feature set:* <STRM>

harbour A large, naturally enclosed and sheltered area of water where vessels can anchor or berth. *Theme:* MARINE *Feature set:* <HBR>

haven A small, naturally enclosed and sheltered area of water where vessels can anchor or berth. *Theme:* MARINE *Feature set:* <HBR>

head¹ A comparatively high protrusion of land into the sea, with a steep face.

Also: headland¹. Theme: MARINE Feature set: <CAPE>

head² A comparatively high protrusion of land into a lake or other inland body of water, with a steep face. *Also:* headland². *Theme:* INLAND WATER *Feature set:* <LCAP>

headland¹ → head¹. Theme: MARINE Feature set: <CAPE>

headland² \rightarrow **head**². Theme: INLAND WATER Feature set: <LCAP>

heath Open, uncultivated land with vegetation typically consisting of low small-leaved shrubs and coarse grasses. *Also:* moor. *Theme:* VEGETATION & DESERT *Feature set:* <PLN>

heights The highest part of a range, especially the peaks of a set of hills or mountains. *Also:* **tops**. *Theme:* RELIEF *Feature set:* <RNGE>

heritage place \rightarrow historic site. Theme: CONSTRUCTED Feature set: <SITE>

hill A conspicuous natural elevation of the earth's surface, rising to a peak less than 300 m above its surrounding terrain. Theme: RELIEF Feature set: <HILL>

hillock A small hill or mound. Theme: RELIEF Feature set: <HILL>

hills A range of naturally elevated landforms, with a general elevation of less than 300 m above their surrounds. *Theme:* RELIEF *Feature set:* <RNGE>

hillside The side or slope of a hill. Theme: RELIEF Feature set: <SLP>

hilltop The top or summit of a hill. Theme: RELIEF Feature set: <PEAK>

historic area An area or precinct showing little or no current activity but which was at one time an area with recognised name and purpose. *Also:* **historic locality**. *Theme:* CONSTRUCTED *Feature set:* <SITE>

historic site A specific place or site which has at one time been the site of an event or activity which is remembered. *Also:* **heritage place**. *Theme:* CONSTRUCTED *Feature set:* <SITE>

historic locality → historic area. Theme: CONSTRUCTED Feature set: <SITE>

historical reconstruction An area or precinct which was at one time an area with recognised name and purpose and which has now been redeveloped to recognise its past. Theme: CONSTRUCTED Feature set: <SITE>

- hole¹ A small local depression, often steep sided, in the sea floor. *Theme:*MARINE *Feature set:* <BATH>
- hole² → waterhole. Theme: INLAND WATER Feature set: <WTRH>
- **homestead** A house with its attendant outbuildings, on a large rural property. *Theme:* CONSTRUCTED *Feature set:* < HMSD>
- hot spring[s] → mineral spring. Theme: INLAND WATER Feature set: <SPRG>
- **hundred** A lands administrative division used in some Australian States. *Theme:* CIVIC *Feature set:* <PRSH>
- inlet¹ A narrow stretch of water reaching inland from a sea. *Theme:* MARINE *Feature set:* <COVE>
- inlet² A narrow stretch of water reaching inland from a lake or other body of water. Theme: INLAND WATER Feature set: <LCOV>
- island¹ An area of land completely surrounded by the sea, and not large enough to be called a continent. Also: isle¹. Theme: MARINE Feature set: <IS>
- island² An area of land completely surrounded by the waters of a lake or other inland body of water. Also: isle². Theme: INLAND WATER Feature set: <LIS>
- island group → archipelago. Theme: MARINE Feature set: <IS>
- isle¹ \rightarrow island¹. Theme: MARINE Feature set: <IS>
- isle² → island². Theme: INLAND WATER Feature set: <LIS>
- islet¹ An area of land surrounded by the sea, smaller than an island but larger than a cay. *Theme: MARINE Feature set:* <IS>
- islet² A small island in a lake or other inland body of water. *Theme: INLAND WATER Feature set:* <LIS>
- **isthmus** A narrow strip of land, bordered on both sides by water, that connects two larger bodies of land. *Also:* **neck**¹. *Theme: MARINE Feature set:* <ISTH>
- jumpup A sudden steep rise or escarpment, especially one presenting as an elevated, step-like obstacle on an ascending road or track. Theme: RELIEF Feature set: <CLIF>
- **knob** A prominent rounded hill, larger than a knoll. *Theme: RELIEF Feature set:* <HILL>
- **knoll** A rounded hill, smaller than a knob, rising to less than 30 m above the surrounding terrain. *Theme: RELIEF Feature set:* <HILL>
- lagoon¹ A relatively small enclosed area of water separated from the open sea by some more or less effective, but not complete, obstacle such as a reef or low sandbanks. *Theme: MARINE Feature set:* <LAGN>

- lagoon² A small body of open fresh water, smaller than a lake, possibly appearing only seasonally. *Theme: INLAND WATER Feature set:* <WTRH>
- lake¹ A relatively large enclosed area of water separated from the open sea by some more or less effective, but not complete, obstacle such as low sandbanks. *Theme: MARINE Feature set:* <LAGN>
- lake² A body of fresh water, usually perennial, surrounded by land. *Theme:*INLAND WATER Feature set: <LAKE>
- **landmark** A notable place, recognised and named by a civic authority, but not primarily constructed for the purpose of commemoration. *Theme: CIVIC Feature set:* <LOCU>
- **ledge** A narrow shelf-like projection on a cliff or on the side of a hill or mountain. *Also:* **shelf**. *Theme: RELIEF Feature set:* <LDGE>
- **local government area** A regional division of a State or Territory administered by local government. *Also:* **district**¹, **municipality**, **shire**. *Theme:* CIVIC *Feature set:* <DI>
- **locality (bounded)** An area with defined boundaries, of a non-urban nature within a local government area. *Theme: CIVIC Feature set:* <LOCB>
- **locality (unbounded)** An area of a non-urban nature within a local government area, without defined boundaries but recognised by local usage. *Theme: CIVIC Feature set:* <LOCU>
- **lookout** An area on the side of a hill or mountain, which provides a view of the surrounding terrain. *Theme: RELIEF Feature set:* <LDGE>
- An incursion into the coastline, smaller than a gulf, and taking the form of a long narrow stretch of water, rounded or loop-shaped at its extremity. Theme: MARINE Feature set: <GULF>
- **marker** A small structure marking the site of a historical event. *Theme:*CONSTRUCTED Feature set: <MONU>
- marsh → swamp. Theme: VEGETATION & DESERT Feature set: <SWMP>
- **massif** A compact portion of a mountain range, containing one or more summits. *Theme:* RELIEF *Feature set:* <RNGE>
- meadow → field. Theme: VEGETATION & DESERT Feature set: <FLD>
- **meander** A curve in the course of a stream, which because of the flat terrain, continually swings in wide loops as it progresses. *Theme:* INLAND WATER Feature set: <BEND>
- mesa A flat table-like upland, which falls away steeply on all sides as escarpments; it is larger in area than a butte but smaller than a plateau. Theme: RELIEF Feature set: <PL>

monolith An extremely large isolated rock. Theme: RELIEF Feature set: <TOR>

monument An obelisk, statue or building erected to commemorate a person or event. *Theme:* CONSTRUCTED *Feature set:* <MONU>

moor → heath. Theme: VEGETATION & DESERT Feature set: <PLN>

morass → swamp. Theme: VEGETATION & DESERT Feature set: <SWMP>

mountain A natural elevation of the earth's surface rising more or less abruptly at least 300 m from the surrounding level. *Theme:* RELIEF *Feature set:* <MT>

mountain lake A lake (lake²) formed in the crater of an extinct volcano. Theme: INLAND WATER Feature set: <LAKE>

mountain peak The top or obvious summit of a mountain. *Also:* peak¹, point³, summit. *Theme:* RELIEF *Feature set:* <PEAK>

mountain range \rightarrow **range**. Theme: RELIEF Feature set: <RNGE>

mountains → range. Theme: RELIEF Feature set: <RNGE>

municipality → local government area. Theme: CIVIC Feature set: <DI>

native well → waterhole. Theme: INLAND WATER Feature set: <WTRH>

neck¹ \rightarrow **isthmus**. Theme: MARINE Feature set: <ISTH>

 $neck^2 \rightarrow ridge$. Theme: RELIEF Feature set: <RDGE>

needle A tall perpendicular sharp-pointed rock which is part of a larger relief feature. *Also*: **pinnacle**². *Theme*: RELIEF *Feature set*: <ROCK>

obelisk A tall tapering four-sided shaft of stone, erected to commemorate a person or an event. *Theme:* CONSTRUCTED *Feature set:* <MONU>

ocean One of the five major geographical divisions of the salt waters that cover the majority of the earth's surface. *Theme:* MARINE *Feature set:* <SEA>

opening → **pass**. Theme: RELIEF Feature set: <PASS>

outcamp → aboriginal outstation. Theme: CONSTRUCTED Feature set: <HMSD>

outstation → aboriginal outstation. Theme: CONSTRUCTED Feature set: <HMSD>

oxbow A small bow-shaped lake, as a remnant of a former meander of a river after the river has straightened its course by cutting through the neck of the meander. *Theme:* INLAND WATER *Feature set:* <WTRH>

pass A narrow route across a relatively low notch or depression in a mountain barrier. Also: opening, passage². Theme: RELIEF Feature set: <PASS>

passage¹ A comparatively deep and narrow route affording a passage for a vessel, as through a reef or between two landmasses. Theme: MARINE Feature set: <STR>

 $passage^2 \rightarrow pass. Theme: RELIEF Feature set: < PASS>$

pasture → field. Theme: VEGETATION & DESERT Feature set: <FLD>

patch → shoal. Theme: MARINE Feature set: <SHOL>

patches → shoal. Theme: MARINE Feature set: <SHOL>

peak¹ → mountain peak. Theme: RELIEF Feature set: <PEAK>

peak² A mountain with a pointed summit. *Theme:* RELIEF *Feature set:* <MT>

peninsula A land feature which projects into the sea, and which is connected to the mainland by a narrow isthmus. *Theme:* MARINE *Feature set:* <CAPE>

pillar \rightarrow column². Theme: RELIEF Feature set: <ROCK>

pinnacle¹ An isolated, tall, perpendicular sharp-pointed rock. *Theme:* RELIEF *Feature set:* <TOR>

pinnacle² \rightarrow needle. Theme: RELIEF Feature set: <ROCK>

plain A tract of country, at least 2500 hectares in extent, the general surface of which is comparatively flat and which is sparsely, if at all, timbered. Theme: VEGETATION & DESERT Feature set: <PLN>

plantation A plot in which trees are planted and cultivated, usually for commercial purposes. VEGETATION & DESERT *Feature set:* <PLAN>

plateau An elevated tract of comparatively flat land with an extent of at least 2500 hectares. Also: tableland. Theme: RELIEF Feature set: <PL>

point¹ A small protrusion of land into the sea. *Theme:* MARINE *Feature set:* <PT>

point² A small protrusion of land into a lake or other inland body of water. *Theme:* INLAND WATER *Feature set:* <LPT>

point³ → mountain peak. Theme: RELIEF Feature set: <PEAK>

- pond → pool. Theme: INLAND WATER Feature set: <WTRH>
- **pool** A small body of still water in a natural hollow. *Also:* **pond**. *Theme:* INLAND WATER *Feature set:* <WTRH>
- **pool spring** A pool which is naturally replenished by a flow of water from a subterranean spring. *Theme:* INLAND WATER *Feature set:* <SPRG>
- **populated place** A bounded locality in a rural area with a relatively small population. *Theme:* CIVIC *Feature set:* <LOCB>
- **post office** A local office for receiving, distributing and transmitting mail, providing telecommunication services etc. *Theme:* CONSTRUCTED *Feature set:* <BLDG>
- prairie → grassland. Theme: VEGETATION & DESERT Feature set: <PLN>
- **precipice** A cliff with a vertical, or nearly vertical, or overhanging face. *Theme:* RELIEF *Feature set:* <CLIF>
- **promontory**¹ \rightarrow cape. Theme: MARINE Feature set: <CAPE>
- **promontory**² An elevated protrusion of land into a lake or other inland body of water. *Theme*: INLAND WATER *Feature set*: <LCAP>
- **pyramid** A high mountain peak formed by three or more adjacent steep-sided glacial basins. *Theme:* RELIEF *Feature set:* <MT>
- railway station A structure beside a railway line with facilities for receiving and discharging passengers and freight. Also: station¹. Theme: CONSTRUCTED Feature set: <RSTA>
- rainforest Dense evergreen forest found in tropical and temperate areas with heavy and constant rainfall. Theme: VEGETATION & DESERT Feature set: <FRST>
- range A series or line of mountain or hill ridges with or without obvious peaks, in which the crests are relatively narrow, at least 16 km in length. Also: mountain range, mountains. Theme: RELIEF Feature set: <RNGE>
- **rapids** A portion of a stream where it descends rapidly, without a break in the slope of the bed sufficient to form a waterfall. *Theme:* INLAND WATER *Feature set:* <WRFL>
- ravine \rightarrow canyon. Theme: RELIEF Feature set: <GORG>
- **reach** A comparatively straight part of a river or channel between two bends. *Theme:* INLAND WATER *Feature set:* <RCH>
- **reef** A mass of rock or other indurated material lying at or near the sea surface that may constitute a hazard to surface navigation. *Theme:* MARINE *Feature set:* <BATH>

region A relatively large area, usually within the bounds of a State or Territory, which is distinguished by certain common characteristics, natural or cultural, and recognised as such for various administrative or cultural purposes. Theme: CIVIC Feature set: <DI>

ridge A long and narrow stretch of elevated ground, generally with a length of less than 16 km. Also: neck². Theme: RELIEF Feature set: <RDGE>

river A major natural stream, usually perennial, in a large catchment basin, which carries water to another river, a lake or the sea. *Theme:* INLAND WATER Feature set: <STRM>

river bend → bend. Theme: INLAND WATER Feature set: <BEND>

river flat A relatively level tract of country without hills and smaller than a plain, caused by the laying down of sediment by a river. Theme: VEGETATION & DESERT Feature set: <PI N>

river mouth The area where a river makes contact with the sea. *Theme: MARINE Feature set:* <ESTY>

rivulet → creek. Theme: INLAND WATER Feature set: <STRM>

road bend An unbounded locality situated at or near a bend in a road. *Theme:* CIVIC Feature set: <LOCU>

road corner → corner¹. Theme: civic Feature set: <LOCU>

roads → anchorage. Theme: MARINE Feature set: <ANCH>

roadstead → anchorage. Theme: MARINE Feature set: <ANCH>

rock¹ An isolated rocky formation submerged or partly submerged in the sea, which constitutes a danger to navigation. Theme: MARINE Feature set: <IS>

rock² A large rocky formation surrounded by the waters of an inland body of water. *Theme:* INLAND WATER *Feature set:* <LIS>

rock³ An isolated rocky outcrop rising sharply from level terrain. *Theme:* RELIEF *Feature set:* <TOR>

 $rock^4 \rightarrow crag. Theme: RELIEF Feature set: < ROCK>$

rock column \rightarrow column². Theme: RELIEF Feature set: <ROCK>

rock face An area of exposed rock, generally in a vertical position on an elevated relief feature. *Theme:* RELIEF *Feature set:* <CLIF>

rockhole A hole excavated in solid rock by water action. *Theme:* INLAND WATER *Feature set:* <WTRH>

- rocks¹ An large and isolated formation of rocky outcrops submerged or partly submerged in the sea, which constitutes a danger to navigation. *Theme:*MARINE Feature set: <IS>
- rocks² A large formation consisting of rocky outcrops surrounded by the waters of an inland body of water. *Theme:* INLAND WATER. *Feature set:* <LIS>
- **rocks**³ An isolated group of large rocky outcrops, rising sharply from level terrain. *Theme*: RELIEF *Feature set*: <TOR>
- **rocks**⁴ A prominent outcrop consisting of several rocky crags on an elevated relief feature. *Theme*: RELIEF *Feature set*: <ROCK>
- **ruin** A fallen and derelict building. *Theme:* CONSTRUCTED *Feature set:* <RUIN>
- run¹ → creek. Theme: INLAND WATER. Feature set: <STRM>
- run² → station². Theme: CONSTRUCTED Feature set: <HMSD>
- **rural place** A place, site or precinct in a rural landscape, generally of small extent, the name of which is in current use. *Theme:* CIVIC *Feature set:* <LOCU>
- **saddle** A low point on a ridge between two higher-standing parts of a mountain range. *Also:* **col**. *Theme:* RELIEF *Feature set:* <PASS>
- saltmarsh → swamp. Theme: VEGETATION & DESERT Feature set: <SWMP>
- salt pan A small non-vegetated hollow, formerly containing water, in which a deposit of salt is left behind owing to evaporation of the water. Theme: VEGETATION & DESERT Feature set: <PAN>
- **sandbank**¹ An undersea ridge of sand, built up by the action of tides, currents, etc, and possibly exposed at low tide. *Also:* **sandbar**¹. *Theme: MARINE Feature set:* < BATH>
- **sandbank**² A ridge of sand in a lake or in the bed of a stream, which is usually exposed above the surface of the water. *Also:* **sandbar**². *Theme: INLAND WATER Feature set:* <LBATH>
- sandbar¹ → sandbank¹. Theme: MARINE Feature set: <BATH>
- sandbar² → sandbank². Theme: INLAND WATER Feature set: <LBATH>
- sandhill(s) → dune(s). Theme: RELIEF Feature set: <DUNE>
- **sandridge** A ridge of drifted sand, formed by the action of the wind. *Theme:*RELIEF *Feature set:* <DUNE>
- sandspit¹ \rightarrow spit¹. Theme: MARINE Feature set: <PT>
- sandspit² \rightarrow spit². Theme: INLAND WATER Feature set: <LPT>

scree A slope or base of a cliff consisting of broken rock fragments. *Theme:* RELIEF *Feature set:* <SLP>

scrub → brush. Theme: VEGETATION&DESERT Feature set: <WOOD>

of the smaller divisions of the salt waters that cover the majority of the earth's surface, in particular one which forms part of one of the five oceans and which is partly enclosed by land. Theme: MARINE Feature set: <SEA>

shallows → shoal. Theme: MARINE Feature set: <SHOL>

shelf \rightarrow **ledge**. Theme: RELIEF Feature set: <LDGE>

shire → local government area. Theme: CIVIC Feature set: <DI>

shoal An area of shallow water. *Also:* patch, patches, shallows. *Theme:* MARINE *Feature set:* <SHOL>

shrine A place or site venerated for its association with a famous person or event. *Theme:* CONSTRUCTED *Feature set:* <MONU>

sink A saucer shaped depression in the earth's surface, usually found in limestone regions, through which water may enter the ground and pass along an underground course. *Theme: RELIEF Feature set:* <DEPR>

slope A significant inclination of the ground surface on the side or end of an elevated relief feature. *Also:* **gradient**. *Theme: RELIEF Feature set:* <SLP>

soak A hollow, often in sandy soil and around the base of granite rocks, where water collects, on or below the surface of the ground. *Also:* **soakage**. *Theme:* INLAND WATER *Feature set:* <WTRH>

soakage →soak. Theme: INLAND WATER Feature set: <WTRH>

sound A relatively long arm of a sea or ocean forming a channel between an island and the mainland or connecting two larger bodies, as, a sea and the ocean, or two parts of the same body; usually wider and more extensive than a strait. *Theme: MARINE Feature set:* <SND>

spire A large rock which is part of an elevated relief feature but which is prominent for its tall tapering aspect, resembling an inverted cone or a pyramid. *Theme: RELIEF Feature set:* <ROCK>

spit¹ A small bank of low land projecting into the sea from the shore. *Also:* **sandspit**¹. *Theme: MARINE Feature set:* <PT>

spit² A small bank of low land projecting into a lake or other inland body of water from the shore. Also: sandspit². Theme: INLAND WATER Feature set:

spring A place at which a flow of water issues naturally from the ground, either continuously or intermittently. Theme: INLAND WATER Feature set: <SPRG>

- **spur** A minor linear projection off an elevated relief feature, less than 2 km in length and decreasing in altitude from the parent feature. *Theme: RELIEF Feature set:* <SPUR>
- State Any of the six major divisions which, with the Territories, make up the federated Commonwealth of Australia. *Theme: CIVIC Feature set:* <STAT>
- **State forest** An area of land proclaimed to be a managed forest under a Forest Act or equivalent legislation. *Theme:* VEGETATION & DESERT *Feature set:* <PLAN>
- station¹ →railway station. Theme: CONSTRUCTED Feature set: <RSTA>
- station² A large rural property maintained for sheep or cattle raising. *Also:* run². *Theme:* CONSTRUCTED *Feature set:* < HMSD>
- **strait** A comparatively deep and narrow route affording a passage for a vessel between two landmasses. *Theme: MARINE Feature set:* <STR>
- **stream** A body of water flowing in a channel or bed. *Also:* **watercourse**. *Theme:* INLAND WATER *Feature set:* <STRM>
- **suburb** A bounded area within a city, town or shire, with an urban character and with a focus of shops, school or transport facility. *Theme: CIVIC Feature set:* <SUB>
- **sugarloaf** A hill shaped such that it has a circular base and tapers to a point at the top. *Also:* **cone**. *Theme:* RELIEF *Feature set:* <HILL>
- summit → mountain peak. Theme: RELIEF Feature set: <PEAK>
- surf break A location close to shore where a permanent obstruction such as a reef, bombora, rock or sandbar causes waves to break, thus making conditions conducive to surfing. Also: surfing spot. Theme: CIVIC Feature set: <LOCU>
- surfing spot → surf break. Theme: CIVIC Feature set: <LOCU>
- **swamp** A tract of land normally saturated with water, with little or no drainage and characterised by a growth of grass or reeds. *Also:* **cogie**, **marsh**, **morass**, **saltmarsh**. *Theme:* VEGETATION & DESERT *Feature set:* <SWMP>
- tableland → plateau. Theme: RELIEF Feature set: <PL>
- **terrace** A series of level narrow strips of land, or one such strip, lying between a slope upwards to hills on one side and a slope, often abrupt, downwards on the other. *Theme:* RELIEF *Feature set:* <SLP>
- **Territory** Any of those administrative divisions which are not fully represented in the Federal Parliament but which, with the six States, make up the federated Commonwealth of Australia. *Theme:* CIVIC *Feature set:* <STAT>
- tops → heights. Theme: RELIEF Feature set: <RNGE>

- **tor** An isolated high rock, commonly one eroded by wind into unusual shapes. *Theme:* RELIEF *Feature set:* <TOR>
- **tower** A prominent hill which is perceived as approximately cylindrical in its elevation. *Theme*: RELIEF *Feature set*: <HILL>
- **town** A commercial nucleus offering a wide range of services and a large number of shops, often several of the same type. *Theme:* CIVIC *Feature set:* <URBN>
- **town site** An area set aside for urban development. *Theme:* CIVIC *Feature set:* <LOCB>
- tree A large arboreal specimen, either living or preserved, identified as a cultural object, usually commemorating a historic event associated with it. Theme: CIVIC Feature set: <SITE>
- **trig station** A point on the ground, the geographic position of which has been determined by geodetic survey. *Theme:* CIVIC *Feature set:* <TRIG>
- **urban area** A town or city with its surrounding commercial, industrial and residential precincts. *Theme:* CIVIC *Feature set:* <URBN>
- **urban place** A place, site or precinct in an urban landscape, the name of which is in current use, but the limits of which have not been defined under the address locality program. *Theme:* CIVIC *Feature set:* <SUB>
- **urban village** A cohesive populated place with some local services in an urban landscape, the name of which is in current use, but the limits of which have not been defined under the address locality program. *Theme:* CIVIC *Feature set:* <SUB>
- vale → valley. Theme: RELIEF Feature set: <VAL>
- valley

 A long area of lower elevation within an area of elevated relief, bounded by hills or mountains, usually with a river flowing through it, and formed by erosion or by movements in the earth's crust. Also: vale. Theme:

 RELIEF Feature set: <VAL>
- village A cohesive populated place in rural surroundings, which may provide a limited range of services to the local area, with residential subdivisions in urban lot sizes. Theme: CIVIC Feature set: <LOCB>
- wall \rightarrow cliff. Theme: RELIEF Feature set: <CLIF>
- **washpool** A natural pool in a stream in which sheep are washed before shearing. *Theme:* INLAND WATER *Feature set:* <WTRH>
- watercourse → stream. Theme: INLAND WATER Feature set: <STRM>
- waterfall A sudden steep descent of water over a natural step in the bed of a stream. Theme: INLAND WATER Feature set: <WRFL>

- waterhole A natural hole or hollow containing water, especially one in the dry bed of an intermittent river. *Also:* hole, native well. *Theme:* INLAND WATER *Feature set:* <WTRH>
- **wetland** An area inundated or saturated by surface water or groundwater at a frequency and duration sufficient to support vegetation typical of swamps, marshes, bogs, etc. *Theme:* VEGETATION & DESERT *Feature set:* <SWMP>
- **wood(s)** A tract of uncultivated tree-covered country which is less extensive than a forest. *Theme*: VEGETATION & DESERT *Feature set*: <WOOD>

Appendix 2: Feature Sets and their Definitions

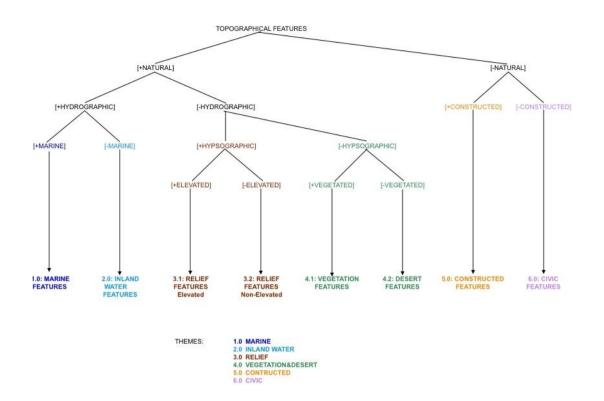
Feature Code	Feature Set Definition	Theme
ANCH	A sheltered location suitable for vessels to anchor	MARINE
BATH	Included terms: anchorage, (roads, roadstead) Any feature of marine waters which is always or usually submerged Included terms: bank ¹ , bar ¹ , bombora, hole, reef, sandbank ¹ (sandbar ¹), shelf	MARINE
BAY	A concave recess made by the sea in the coastline, larger than <cove> but smaller and more convex than <bght> Included terms: bay¹</bght></cove>	MARINE
BCH	A sloping sea shore that is periodically washed by waves or tides and is usually covered with sand or gravel Included terms: beach ¹	MARINE
BEND	A section of a stream which incorporates a significant change in the stream's general direction <i>Included terms:</i> bend (elbow, river bend), meander	INLAND WATER
BGHT	A large-scale indentation in a coastline, larger and not so markedly recessed as <bay> Included terms: bight</bay>	MARINE
BLDG	A building constructed as a facility for work, education or residence Included terms: post office	CONSTRUCTED
CAPE	A large piece of land jutting out into the sea Included terms: cape (promontory¹), head¹ (headland¹), peninsula	MARINE
CAVE	A hollow in the earth, especially one which opens more or less horizontally into the side of <clif> or <hill> features Included terms: blowhole, cave (cavern), grotto</hill></clif>	RELIEF
CEM	A burial ground, such as a cemetery or graveyard	CIVIC
CHAN	Included terms: cemetery, graveyard Part of a marine route through shallow waters, which is deep enough to be navigable	MARINE
CLIF	Included terms: channel A perpendicular or steep face of rock on an elevated relief feature Included terms: bluff, breakaway, cliff (wall), escarpment, jumpup,	RELIEF
CNTY	precipice, rock face A unit of land administration, larger than a <prsh> Included terms: county</prsh>	CIVIC
COVE	A concave recess or inlet in the coastline, smaller than a <bay> Included terms: arm¹, cove¹, inlet¹</bay>	MARINE
DEPR	A large depression or open hollow in the landscape <i>Included terms:</i> amphitheatre, basin, catchment, crater ² , depression, sink	RELIEF
DI	An area of administration or responsibility, recognised by local government, tourist authority, or such	CIVIC
DSRT	Included terms: local government area (district ¹ , municipality, shire), region A large tract of land with such low precipitation that it will not adequately support vegetation Included terms: desert	RELIEF
DUNE	A ridge or ridges of drifted sand.	RELIEF
ENTR	Included terms: dune[s] (sandhill[s]), sandridge A passage into enclosed waters	MARINE
ESTY	Included terms: entrance The mouth of a river where tidal effects are evident and where fresh water and sea water mix	MARINE
FLD	Included terms: estuary, river mouth Cultivated ground, prepared or productive for agriculture	VEGETATION & DESERT
FRST	Included terms: field (meadow, pasture), garden, paddock Uncultivated tree-covered land of considerable extent Included terms: forest, rainforest	VEGETATION & DESERT
GORG	A steep-sided narrow valley Included terms: canyon (gorge, ravine), chasm, cirque	RELIEF

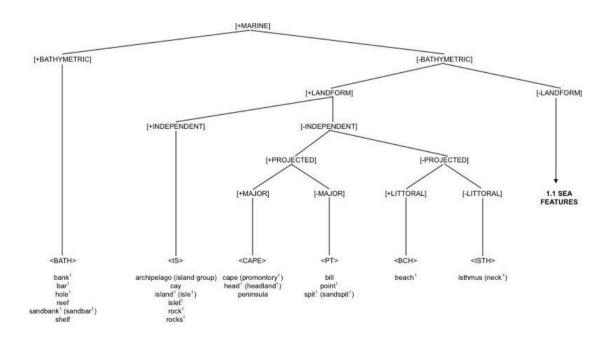
Feature Code	Feature Set Definition	Theme
GULF	A recess made by the sea in the coastline, narrower and usually larger than <bay> Included terms: gulf, loop</bay>	MARINE
HBR	A large body of water sheltered by surrounding land and providing protection for vessels	MARINE
HILL	Included terms: harbour, haven An elevation of the earth's surface, less than 300 m from foot to summit, rising conspicuously from the surrounding level but not	RELIEF
HMSD	normally an isolated feature Included terms: hill, hillock, knob, knoll, sugarloaf (cone), tower An area of rural land with residential facilities, either set aside for an Indigenous community or for the raising of stock such as sheep and cattle	CONSTRUCTED
IS	Included terms: aboriginal outstation (outcamp, outstation), homestead, station ² (run ²) A tract or tracts of land surrounded by water and not large enough to be called a continent Included terms: archipelago (island group), cay, island ¹ (isle ¹), islet ¹ , rock ¹ , rocks ¹	MARINE
ISTH	A narrow strip of land, bordered on both sides by water, which connects two larger bodies of land	MARINE
LAGN	Included terms: isthmus (neck¹) An area of sheltered water separated from the sea by low banks or by reef, and with only a narrow entrance or entrances to the sea	MARINE
LAKE	Included terms: lagoon ¹ , lake ¹ A stretch of fresh water of considerable size, surrounded by land Included terms: lake ² , mountain lake	INLAND WATER
LBATH	Any feature of non-marine waters which is always or usually submerged	INLAND WATER
LBAY	Included terms: bank ² , bar ² , sandbank ² (sandbar ²) A concave recess made in the shore of a lake, larger than <lcov> Included terms: bay²</lcov>	INLAND WATER
LBCH	A sloping shore of a lake or a low stretch of river's edge, usually covered with sand or gravel. Included terms: beach ²	INLAND WATER
LCAP	A large piece of land jutting out into a lake or other inland water body	INLAND WATER
LCOV	head ² (headland ²), promontory ² A concave recess or inlet in the shore of a lake, smaller than <lbay></lbay>	INLAND WATER
LDGE	Included terms: arm², cove², inlet² A narrow horizontal shelf-like surface on a <mt> or <hill> feature Included terms: ledge (shelf), lookout</hill></mt>	RELIEF
LIS	A tract or tracts of land surrounded by water within a lake or river	INLAND WATER
LOCB	Included terms: island ² (isle ²), islet ² , rocks ² A non-urban area or locality, with defined boundaries, within a local authority or other legislative area Included terms: district ² , locality [bounded], populated place, town site,	CIVIC
LOCU	village A non-urban area or locality, without defined boundaries, within a local authority or other legislative area Included terms: boundary, corner¹ (road corner), corner², fishing spot, landmark, locality [unbounded], road bend, rural place, surf break (surfing	CIVIC
LPT	A protrusion of land, smaller than an <lcap> feature, into the waters of a lake or river, or the outer end of such a protrusion</lcap>	INLAND WATER
MONU	Included terms: point ² , spit ² (sandspit ²) A structure by which the memory of persons or things is preserved Included terms: cairn, column ³ , marker, monument, obelisk, shrine	CONSTRUCTED

Feature Code	Feature Set Definition	Theme
MT	A major elevation of the earth's surface, which is arbitrarily marked as greater than 300m from foot to summit, rising conspicuously from the surrounding level but not normally an isolated feature <i>Included terms:</i> mountain, peak ² , pyramid	RELIEF
PAN	A small non-vegetated area, often a shallow depression, which may hold water for some time after rain <i>Included terms:</i> claypan, salt pan	VEGETATION & DESERT
PASS	A relatively horizontal opening between hills or mountains or within a range	RELIEF
PEAK	Included terms: gap, pass (opening, passage ²), saddle (col) The uppermost prominent point of a height feature Included terms: hilltop, mountain peak (peak ¹ , point ³ , summit)	RELIEF
PL	An extensive area of relatively flat land in an area of high relief <i>Included terms:</i> mesa, plateau (tableland)	RELIEF
PLAN	Cultivated ground for arboriculture	VEGETATION & DESERT
PLN	Included terms: arboretum, plantation, State forest Ground with non-arboreal vegetation, not being wetland and not cleared for agriculture	VEGETATION & DESERT
	Included terms: bottom, clearing, downs, flat, grassland (prairie), heath (moor), plain, river flat	
PRSH	A unit of land administration, smaller than a <cnty> Included terms: hundred, parish</cnty>	CIVIC
PT	A protrusion of land into the sea, smaller than a <cape> feature, or the outer end of such a protrusion</cape>	MARINE
RCH	Included terms: bill, point ¹ , spit ¹ (sandspit ¹) A straight section of a river, especially a navigable river between two bends	INLAND WATER
5565	Included terms: reach	
RDGE	A long and narrow stretch of elevated ground on a mountain or hill or within a range Included terms: fault, ridge (neck²)	RELIEF
RNGE	An extended line of mountains or hills forming a connected system. <i>Included terms:</i> divide, heights (tops), hills, massif, range (mountain range, mountains)	RELIEF
ROCK	A prominent outcrop of stone on another height feature Included terms: column ² (pillar, rock column), crag (rock ⁴), needle	RELIEF
RSTA	(pinnacle ²), rocks ⁴ , spire A place where trains stop for passengers or freight Included terms: railway station (station ¹)	CONSTRUCTED
SEA	The salt waters that cover the greater part of the earth's surface, or a part of those waters	MARINE
SHOL	Included terms: ocean, sea An expanse of shallow water	MARINE
OHOL	Included terms: shoal (patch, patches, shallows)	W/ WXIIVE
SITE	A location of a former cultural feature, especially one which commemorates that feature Included terms: historical reconstruction, historic area (historic locality),	CONSTRUCTED
SLP	historic site (heritage place), tree A gradient on a height feature Included terms: hillside, scree, slope (gradient), terrace	RELIEF
SND	An arm of the sea which extends between an island and the mainland or otherwise connects two larger bodies of water, but which is wider and more extensive than <str> features</str>	MARINE
SPRG	Included terms: sound A flow of water issuing naturally out of the ground, either continuously or intermittently	INLAND WATER
SPUR	Included terms: mineral spring (hot spring[s]), pool spring, spring A narrow linear projection from a mountain or hill, normally less than 2 km long and decreasing in elevation from the parent feature Included terms: buttress, spur	RELIEF

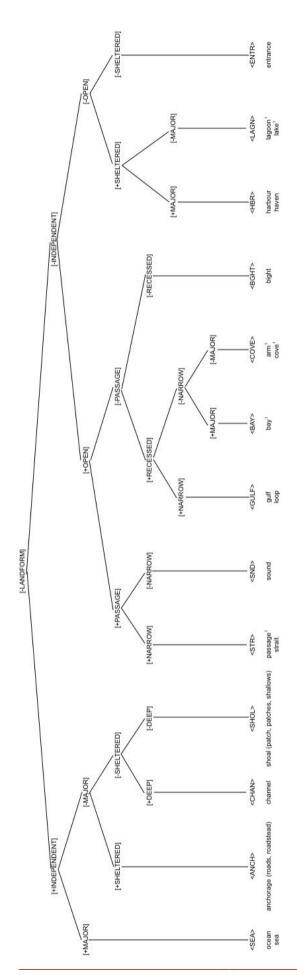
Feature Code	Feature Set Definition	Theme
STAT	A major political and administrative division, as a State or Territory Included terms: State, Territory	CIVIC
STR	A narrow passage which connects two larger bodies of water Included terms: passage ¹ , strait	MARINE
STRM	A course of running water Included terms: anabranch, backwater (backwash), creek (brook, burn, rivulet, run¹), gully, river, stream (watercourse)	INLAND WATER
SUB	An area within a city, town or shire, principally of urban character <i>Included terms:</i> suburb, urban place, urban village	CIVIC
SWMP	A tract of low-lying land normally saturated with water, having little or no drainage and characterised by a growth of grass or reeds <i>Included terms:</i> cowal, swamp (cogie, marsh, morass, saltmarsh), wetland	VEGETATION & DESERT
TOR	A prominent and isolated mass of rock or rocks Included terms: boulder, butte, column ¹ , monolith, pinnacle ¹ , rock ³ , rocks ³ , tor	RELIEF
TRIG	A point with elevation or position determined by survey Included terms: trig station	CONSTRUCTED
URBN	An area which is designated as a town or city Included terms: city, town, urban area	CIVIC
VAL	A relatively low region within an area of elevated relief, and bounded by hills or mountains. Included terms: dell, valley (vale)	RELIEF
VCRT	A circular depression formed at or near the peak of a volcanic structure Included terms: crater ¹	RELIEF
WOOD	Uncultivated tree-covered land, not perceived as being as extensive as <frst> features Included terms: brush (scrub), bush, grove (copse), wood[s]</frst>	VEGETATION & DESERT
WRFL	A sudden descent of water over a step or steps in the bed of a <strm> feature Included terms: cascade (falls), cataract, rapids, waterfall</strm>	INLAND WATER
WTRH	A natural hole or hollow containing water, sometimes in the dry bed of an intermittent river, constituting a pool or small lake <i>Included terms:</i> billabong, gnamma hole, lagoon ² , oxbow, pool (pond), rockhole, soak (soakage), washpool, waterhole (hole, native well)	INLAND WATER

Appendix 3: The Taxonomy of Feature Sets and Terms

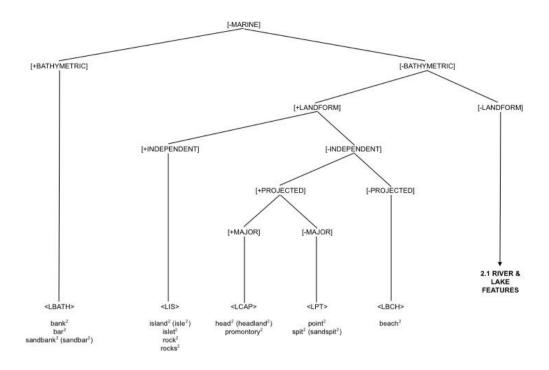




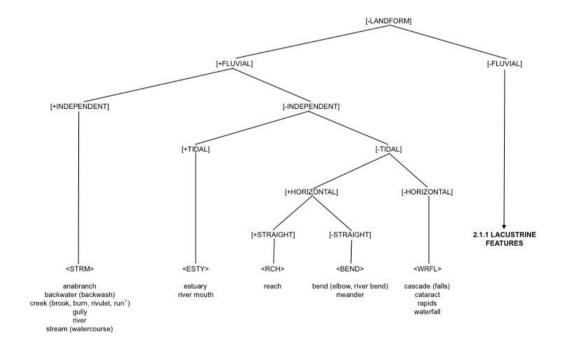
1.0 Marine features



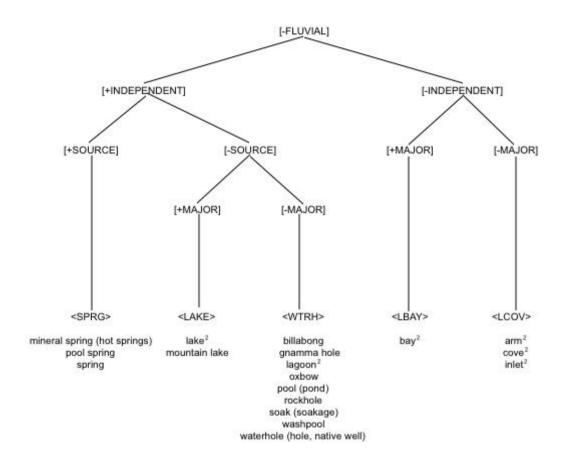
1.1 Sea features



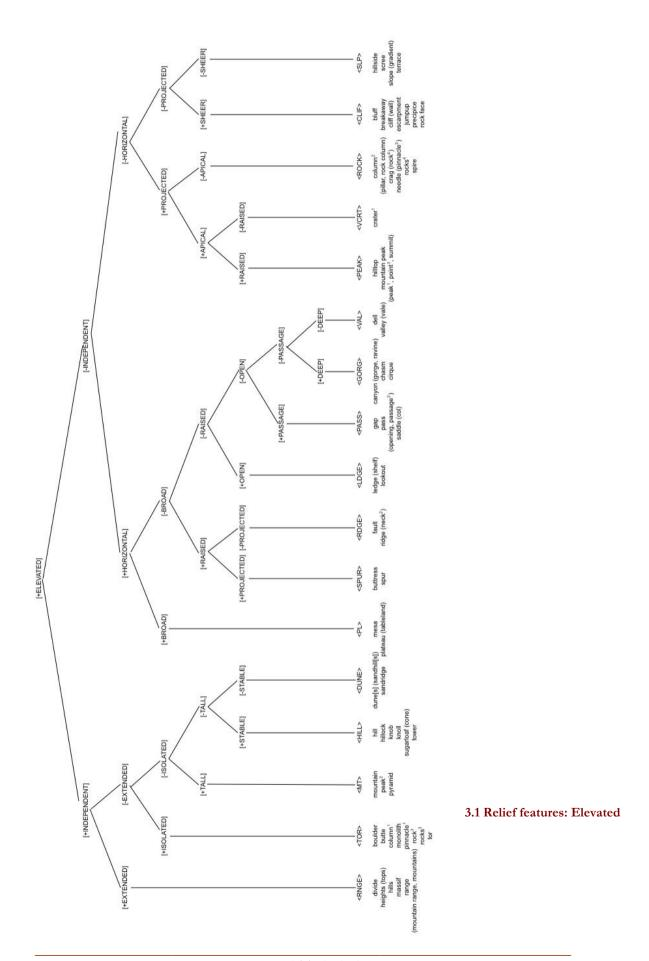
2.0 Inland water features

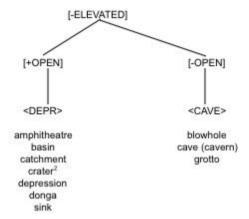


2.1 River and Lake features

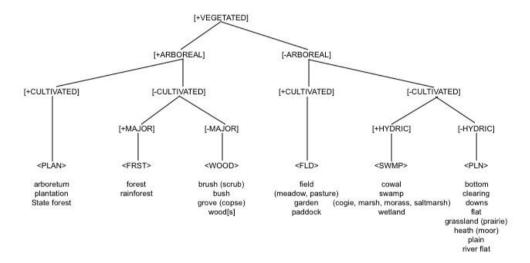


2.1.1 Lake features



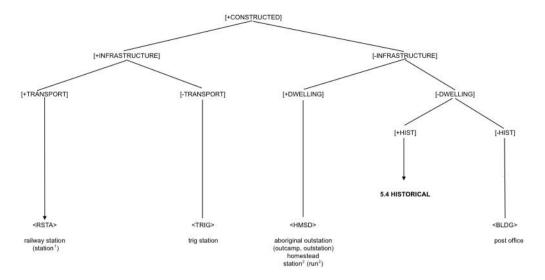


3.2 Relief features: Non-elevated

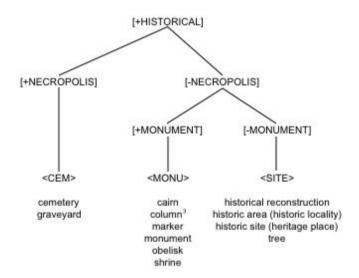


4.1 Vegetation features

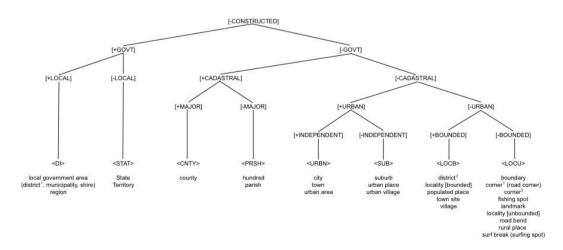




5.0 Constructed features



5.4 Historical features



6.0 Civic features